



CIUDAD JUAREZ

REGION OVERVIEW



O Area: 250,000 km² (96,500 mi²) (13% of Mexico)

Population: 3.7 M Inhabitants (3% of Mexico)

O Population density: 14 per km² (37 per mi²)

Municipalities: 67

Main cities:

Chihuahua (capital)

Juarez (largest)

O Border crossings: 10

OPERIOR OF CONTRACT OPERIOR OF CONTRACT



Population

3.7 Million Inhabitants

By gender	
Women	Men
50%	50%

By age		
Under 30	Over 30	
50%	50%	


By age range		
0-14	15 - 54	55-85+
25%	59%	16%

Education

1.1 Million students

School Graduates	High School	Middle School	Elementary School	Preschool
22%	13%	17%	37%	11%
247 K	147 K	192 K	411 K	124 K

40K Engineering Students



In 2021, Chihuahua border crossings accounted for:

- 1 Million commercial trucks
- 10 Million private vehicles
- 4.2 Million pedestrians



1st Place

Nationwide in Total Exports

Trade:

\$124 Billion (2021)

Imports
48%

Exports
52%



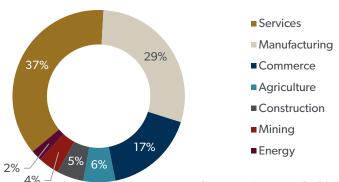


Chihuahua
6.90%

Mexico
4.8%



GDPState GDP – 4th Trimester 2021



Current Prices: 3.6% National GDP

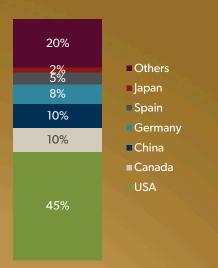
In 2021, Chihuahua received \$ 1,843 MUSD in FDI which represent 6% of the total nation wide



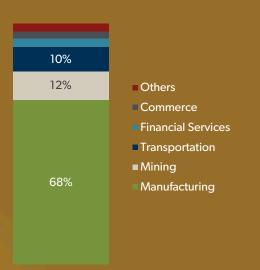
IMMEX Is defined as an instrument to temporarily import goods and services that will be manufactured, transformed or repaired, and then re-exported without payment of taxes, compensatory quotas, and other specific benefits

FDI in Chihuahua

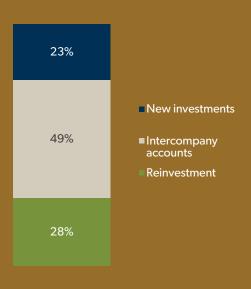
By Country of Origin (2021)



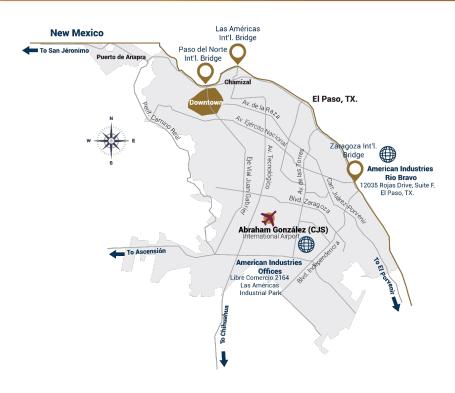
By Sector (2012-2021)



By Type (2021)



WHY CIUDAD JUAREZ



- **OPERIOR 1,500,000**
- **Output** Economic Active Population: 760,000
- Area: 3,561 km²(1,375mi²)
- **© Elevation:** 1,137 m. (3,730 ft.)
- **O Avg. Temp.:** $5^{\circ}\text{C} 27^{\circ}\text{C} (41^{\circ}\text{F} 81^{\circ}\text{F})$
- Available Work Force: 41,000
- Turnover (monthly avg.): Under 7%
- Absenteeism (montly avg.): Under 4%
- **IMMEX Companies:** +325 (2nd)
- **IMMEX Employment:** +335,000 (1st)

WHY CIUDAD JUAREZ

Education

O Graduates (per year): +15,200

Technicians (per year): +3,900

Our Universities: +38

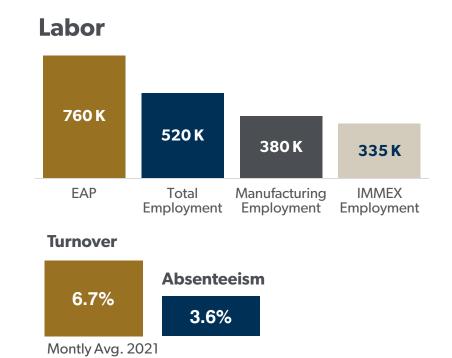
R&D Centers: +4

Logistics

O Border: El Paso, TX

FTL Cost: \$150 USD (CDJ-ELP)

• LTL Cost: \$80 USD (CDJ-ELP)



MANUFACTURING INDUSTRY KEY PLAYERS



MAYOR INDUSTRIAL SECTORS







MOBILITY INDUSTRY



CONSUMER AND CAPITAL GOODS INDUSTRY



BIOMEDICAL INDUSTRY



OUR CLIENTS

Ocd. Juarez (+30)



LABOR

WAGES	Total Cost (USD/Hr)*	
Unsikilled Labor	Min	\$4.39
	Max	\$4.57
Skilled Labor	Min	\$4.76
	Max	\$6.57

- Minimum Wage 2022 (All of MX): 8.6 USD / Day
- Minimum Wage 2022 (Border Strip): 13 USD / Day

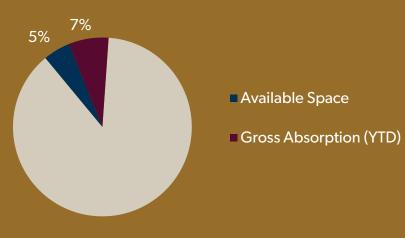
REAL ESTATE (Q3 2022)

Market Size (# of buildings)

565

Section 1	USD/M ² /Month	USD/Ft ² /Month
Avg. Lease Rate	\$6.77	\$0.63





Industrial Parks: +16

Industrial Zones: +22

WHY CIUDAD JUAREZ

Strategic Location

- O Located between 3 states and 2 nations is an attractive asset for industry.
- 2nd Largest commercial border crossing

Infrastructure

- Easy access to Central and North American markets
- US I-25, I-10 and the Pan-American Highway connect all roads in the U.S. and Mexico.





WHY CIUDAD JUAREZ

International Railway System.

Main US and Mexico service providers

International Airports: Juarez and El Paso

• + 46 direct flights to major US and Mexico cities





LEISURE: JUAREZ CHIH. / EL PASO TX. / LAS CRUCES NM



Samalayuca Dunes (CDJ)



Cathedral & Downtown (CDJ)



Downtown & Nightlife (ELP)



9 Golf Courses (CDJ, ELP, LC)



La Rodadora Kids Interactive Museum (CDJ)



Soccer (CDJ)



Minor League Baseball (ELP)



Zoo (ELP)



Wineries (ELP, LC)

http://www.visitajuarez.com





Thank You

www.americanindustriesgroup.com

Mexico: 800 AI SALES (247 2537)

USA Toll-free: +1 (877) 698 3905

CA: +1 (844) 422 4922 12035